Minerals and Waste Joint Plan Preferred Options Policies Map (Draft) October 2015

Introduction

The NPPF requires that Local Plans indicate broad locations for land use policies on a policies map. As part of this consultation detailed policies maps have been prepared. The policies map illustrates geographically the policies in the Plan, based on an Ordnance Survey map base. The map includes a range of information such as assets and designations, minerals safeguarding areas and site allocations.

The Joint Plan Area covers a large area. A number of separate theme-based maps have been prepared to help with illustrating some of the large scale constraints, there are 4 maps showing the large scale constraints and these cover

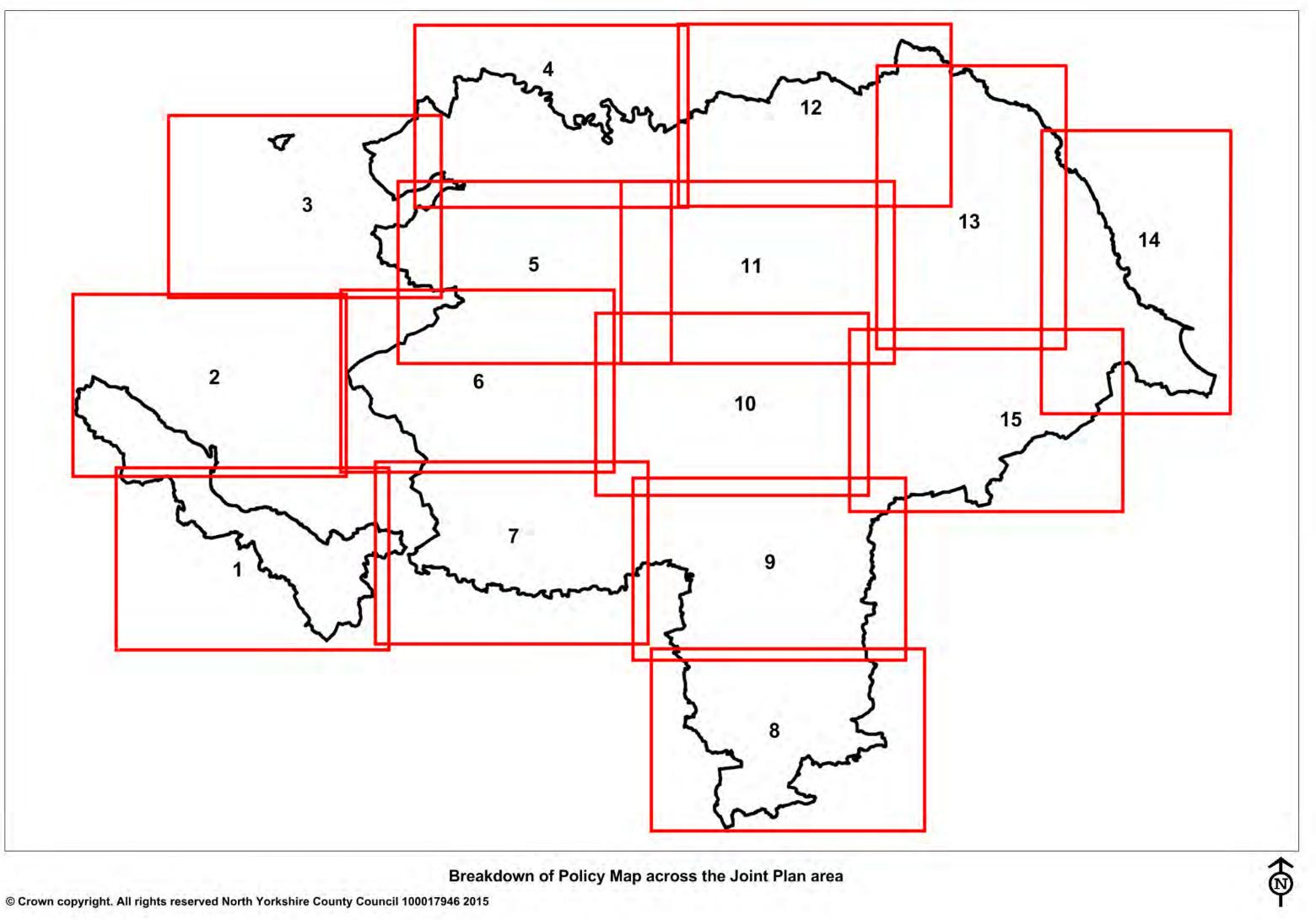
- Aerodrome safeguarding zones;
- Agricultural land classification;
- Development high risk areas;
- Water environment including flood risk.

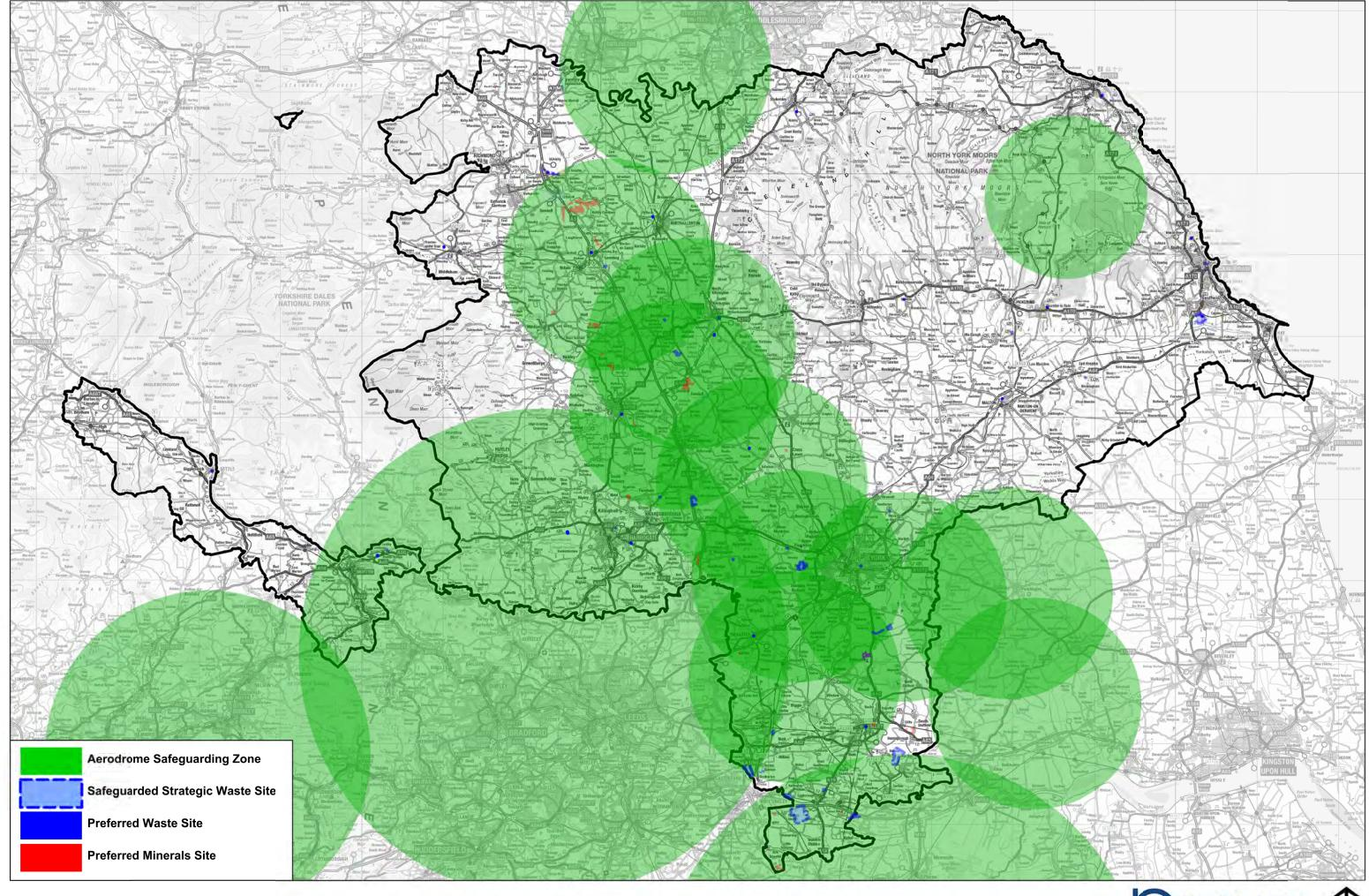
To help ensure the Policies map is user friendly the area has been subdivided into 15 sections, to help show the more detailed constraints.

There have been 2 sets of 15 maps produced; one set shows the environmental and historical constraints while the other shows mineral resource areas and mineral safeguarding areas.

In terms of hydrocarbon licencing currently only the adopted Petroleum Exploration and Development Licences are shown on the Policies map, these may be updated in the future in light of the 14th Round of Licencing which is currently ongoing.

All of the maps include the preferred sites so it is easy to see which constraints affect each site. At this stage the policies map has been produced as a document, it is expected that an interactive version will be available to view on the web at publication and submission stages.

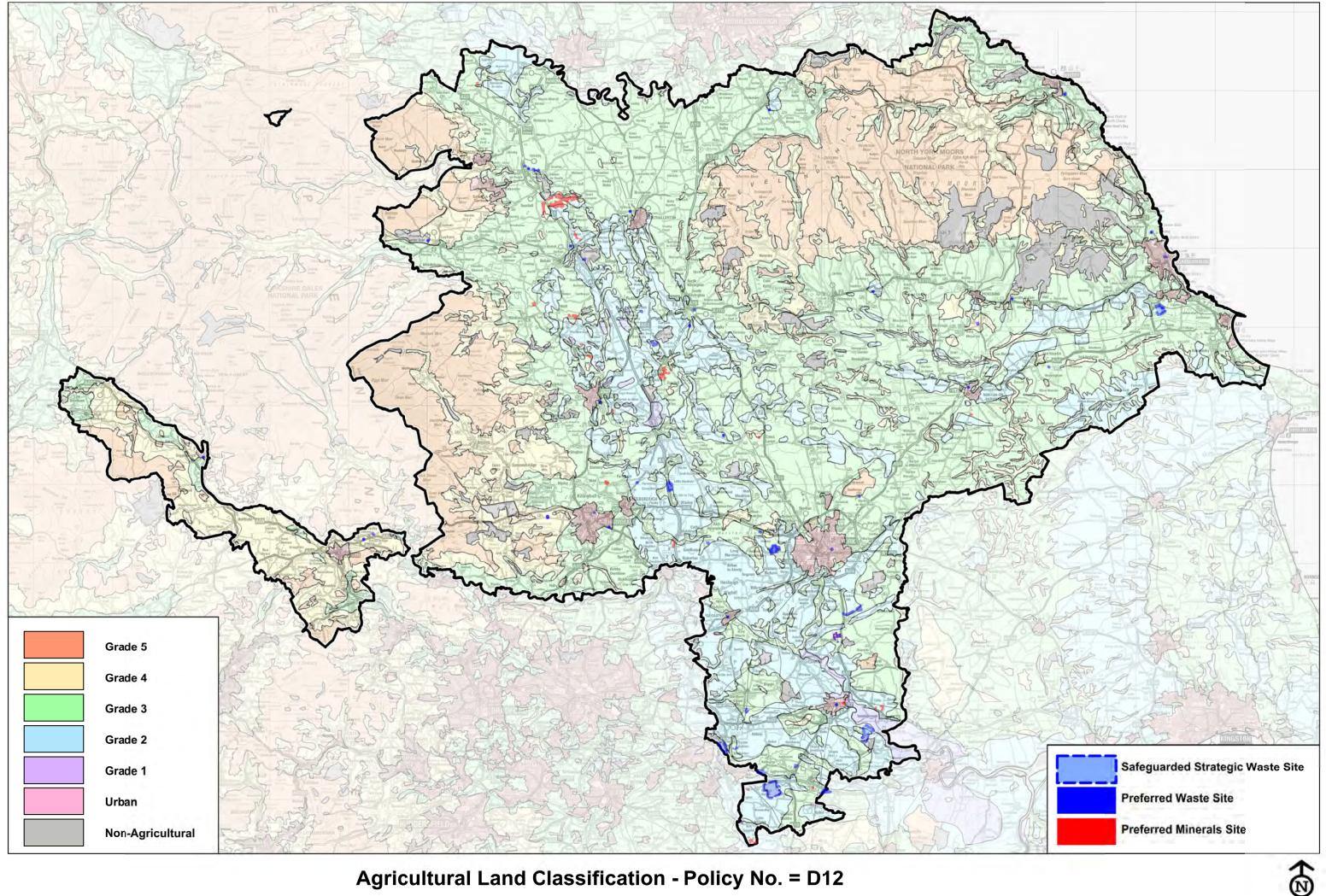




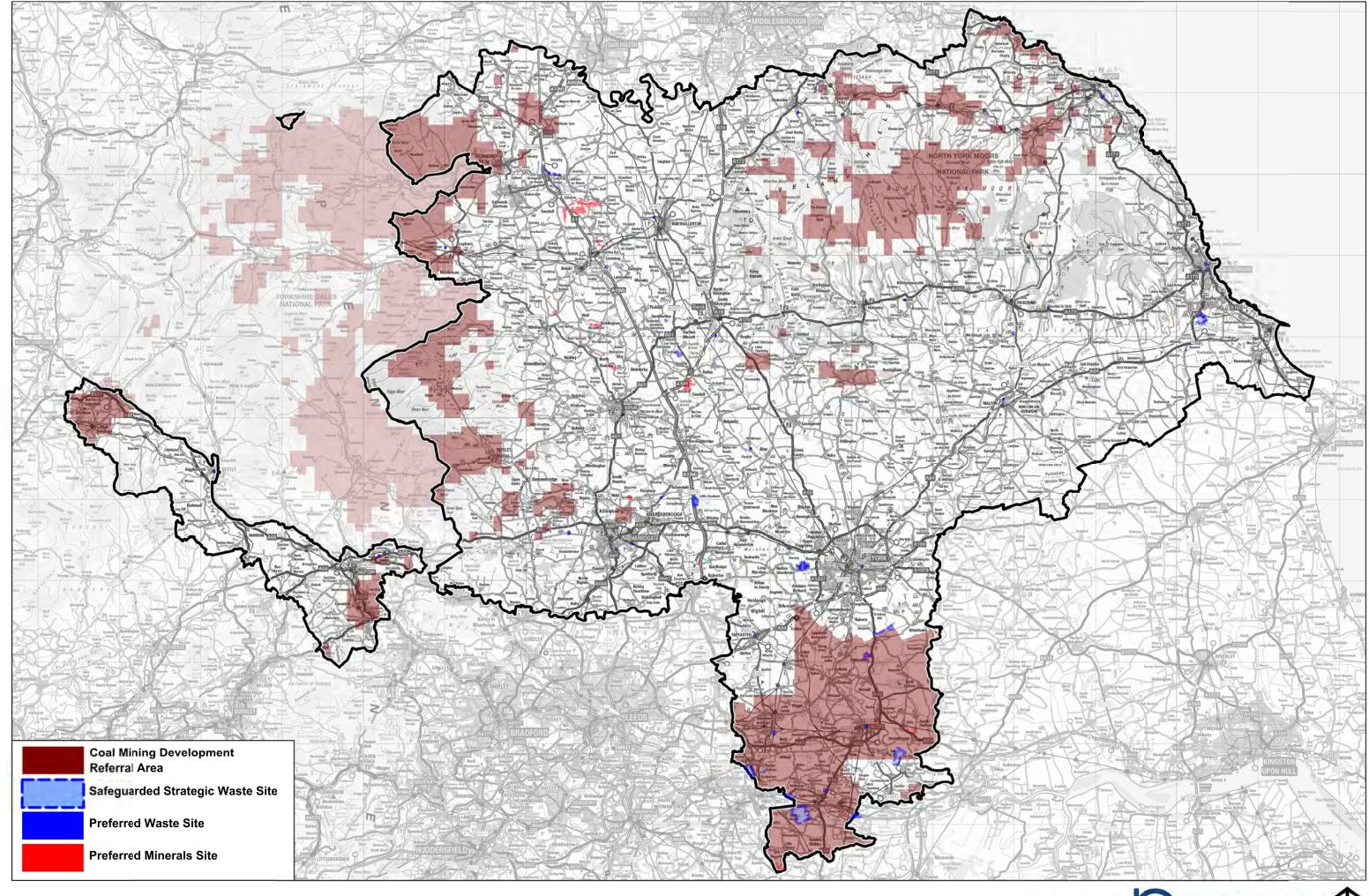
Aerodrome Safeguarding - Policy No. = D10







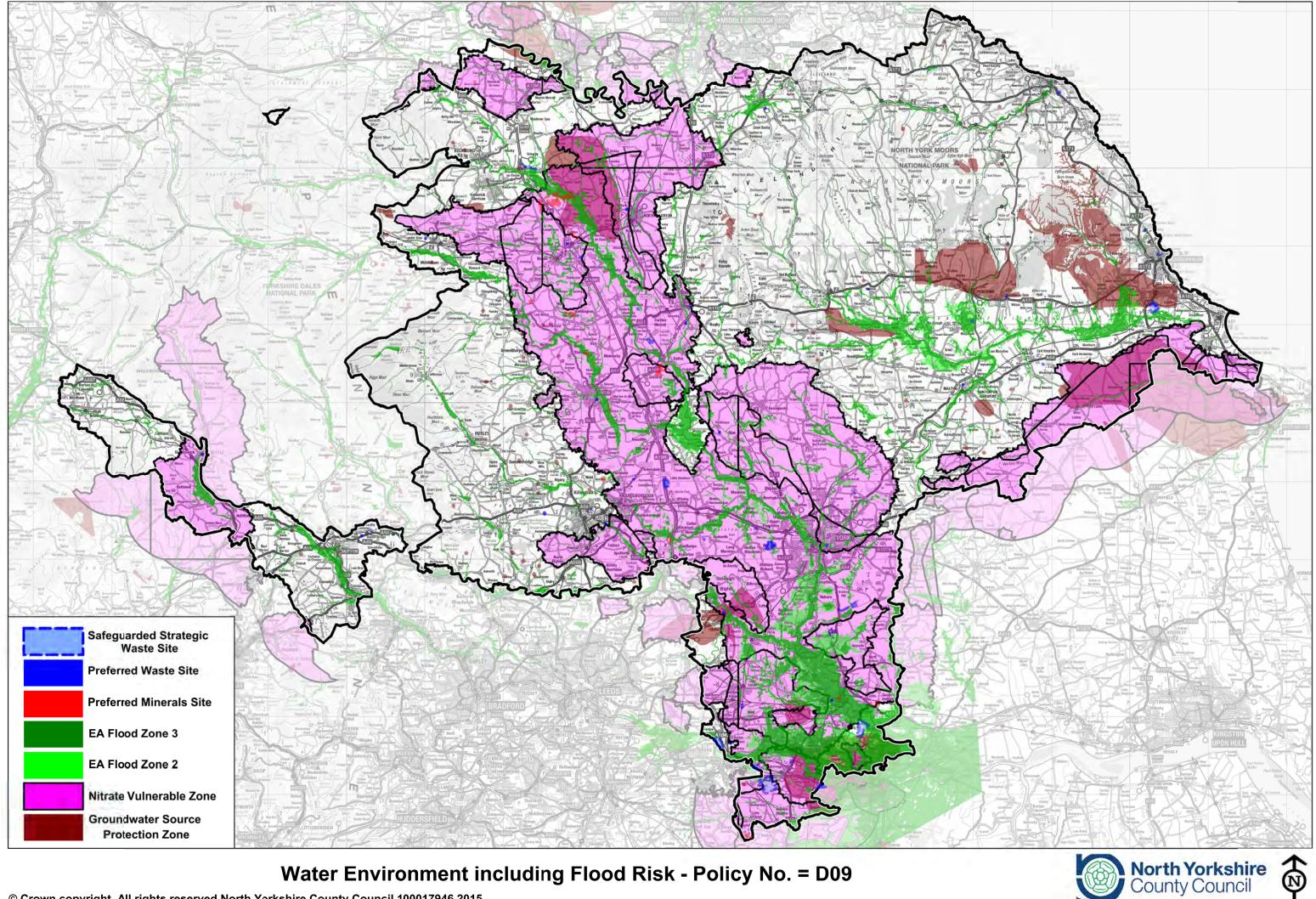
Agricultural Land Classification - Policy No. = D12



Coal Mining Development Referral Area - Policy Ref No.



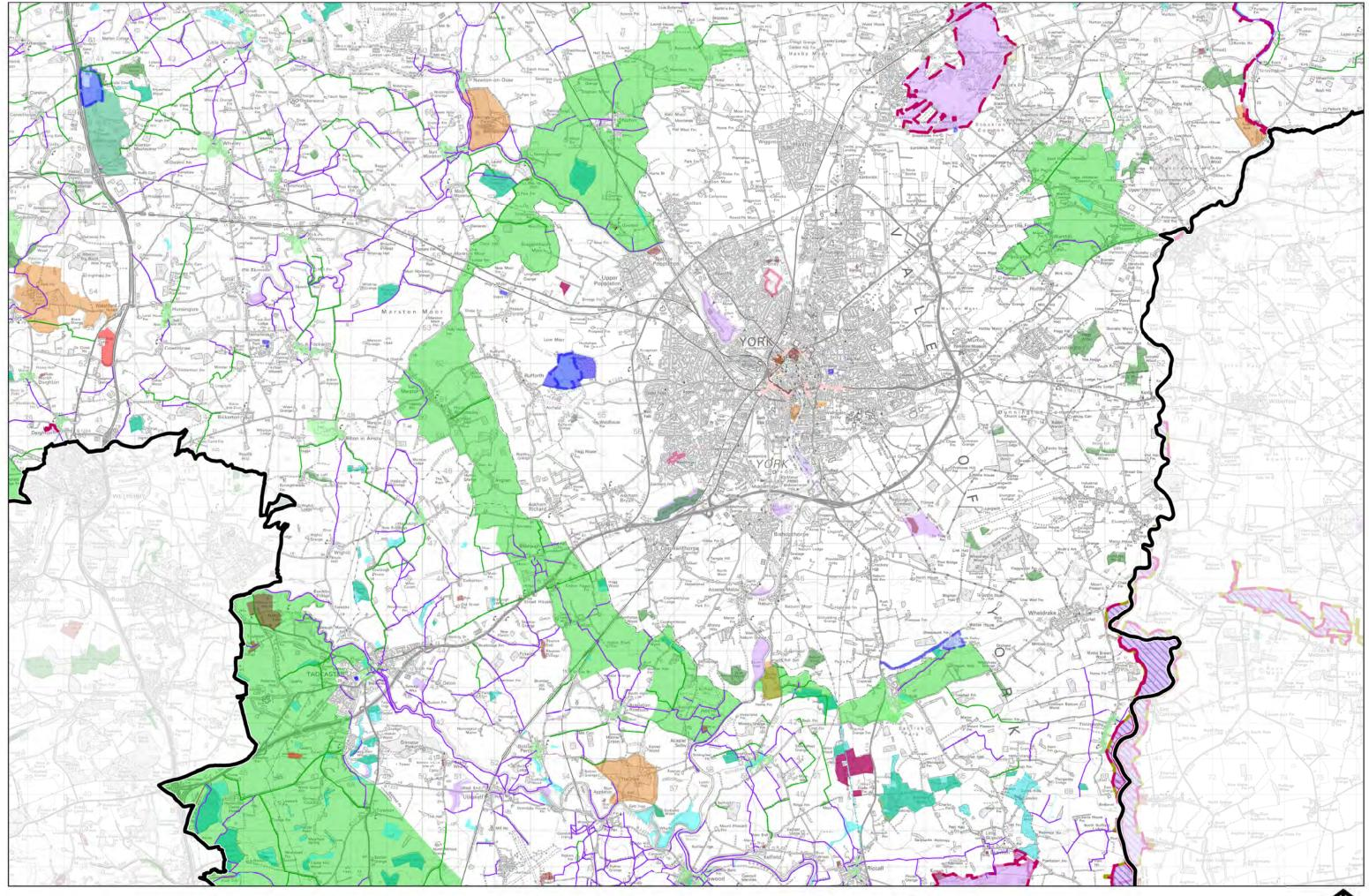




Water Environment including Flood Risk - Policy No. = D09

Environmental and Historic Designation Map - KEY





Environmental and Historic Designations - MAP NINE



Minerals Resource Safeguarding Map - KEY



Preferred Waste Site

Safeguarded Strategic Waste Sites

Preferred Minerals Site

Ancilliary Infrastructure



Railheads and Wharves



Vein Minerals Dormant Site



Gypsum Permission



Polyhalite



Potash



Potash Safeguarding Area



Silica Sand

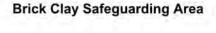






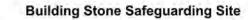
Brick Clay




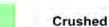


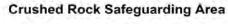
Building Stone













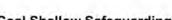
Sand & Gravel



Sand & Gravel Safeguarding Area











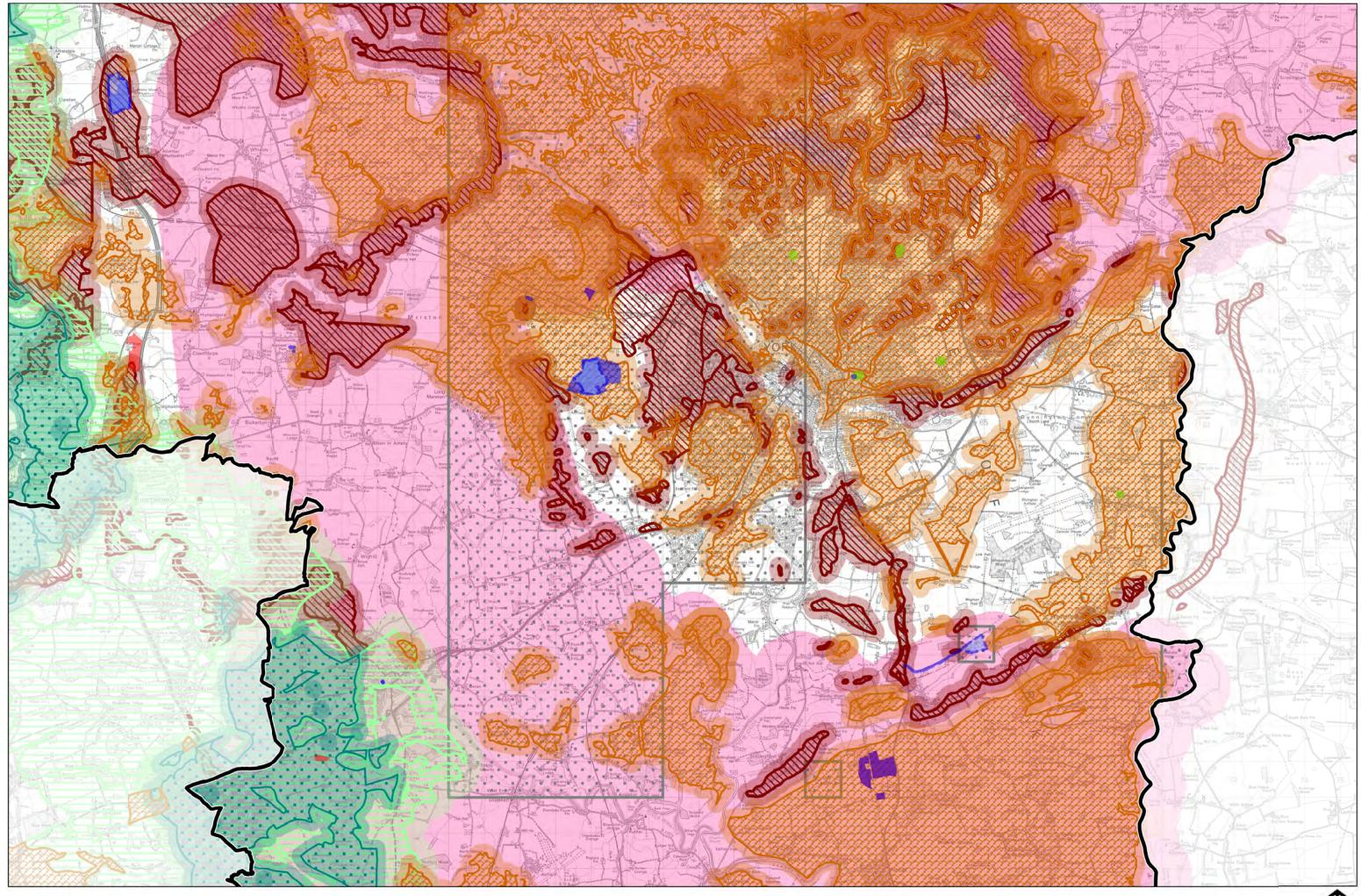








Planning area boundary



Minerals Resource Safeguarding Areas - MAP NINE

© Crown copyright. All rights reserved North Yorkshire County Council 100017946 2015. Reproduced with the permission of the British Geological Survey ©NERC. All rights Reserved

